The Community Data Program

communitydata.ca



Overview

- 1. What is the Community Data Program?
- 2. What datasets are available through the program?
- 3. What have other members done with the data?

Program

Note: Items 4-7 are covered in orientation sessions but not this PowerPoint

- 4. What is communitydata.ca?
- 5. How do I find data?
- 6. How do I use the data?





WHAT IS THE COMMUNITY DATA PROGRAM?



Origins of the program

- Established in the 1990s
- Data cost sharing strategy
- From Statistics Canada primarily
- Analyze and report on socioeconomic trends
- Focus on small area geography







The Community Data Program helps municipalities and community sector organizations

• •

Monitor and report on trends

Acquire customized data

Reduce costs

Build capacity

Advocate for community data



What do members get?







Data	Capacity building	Networking
Direct access to web- based customized community data	Data analysis tools and training	National network with teleconferences and annual face-to-face events



What is a Consortium?

Legal group of organizations focused on the implementation of a public service goal

Established at the community level

Multi-stakeholder, multi-sector

Comes together to acquire data

Functions as a Community Development entity

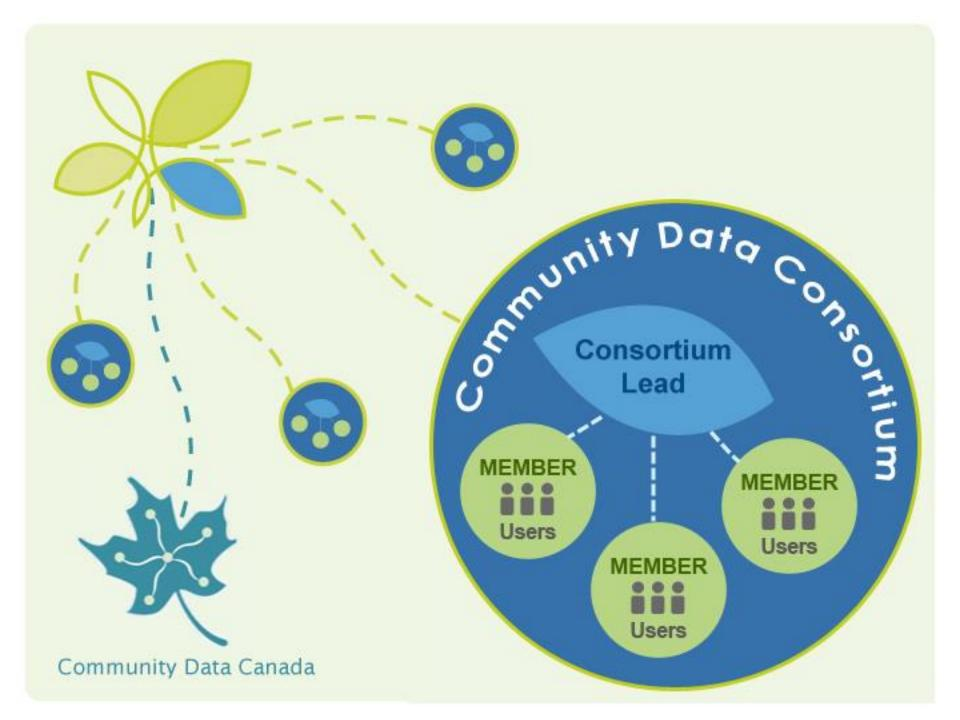


Examples of Member Organizations

Municipal governments Local United Way chapters Community health centres Social planning councils School boards Immigration and youth services Libraries Economic development agencies







WHAT DATASETS ARE AVAILABLE THROUGH THE PROGRAM?



Broadly speaking...

- Smallest possible geographic scale
 - Always sub-provincial
 - Lower- and upper-tier municipalities
 - Neighbourhood and block
- Custom Statistics Canada data
 - Custom cross-tabulations
 - Custom boundaries
- Analysis, reporting, visualization tools
- Links to open data



Census and Taxfiler (T1FF) data

Census and NHS

Standard Census geographies and custom geographies

- Community profiles
- Target group profiles
- Topic-based tabulations (standard and custom)
- Community Poverty
 Project (custom for CDP)

Taxfiler (T1FF)

Standard postal geographies and some Census geographies

- Family data
- Individual data
- Seniors
- Financial data and charitable donations
- Migration
- Inequality and working poverty (custom for CDP)



Other small area data

Canadian Business Patterns

Census Tract and Census
Subdivision

Credit Report Characteristics

Six-digit Postal Code

Permanent residents data cube (CIC)

Census Subdivision

Postal Code Conversion File ENVISION CensusPlus

Building Permits

Census Subdivision



Selection of data products from Schedule B

Organisation	Data product	CMA/CA	00	CSD	Postal City	FSA	CT	DA	Rural PC	PC	Custom
TransUnion	Credit Report Characteristics									~	
Statistics Canada	Census Profile	6	6	6		6	6	6			~
Statistics Canada	Census Topic-Based Tabulations	6	6	6		6	~	~			~
Statistics Canada	NHS Profile	6	6	6			~	~			~
Statistics Canada	NHS Topic-Based Tabulations	6	6	~			~	~			~
Statistics Canada	Census/NHS Target Group Profiles	~	~	~			~	~			~
Statistics Canada	Census/NHS Custom Crosstabulations	~	~	~			~	~			~
Statistics Canada	Canadian Business Patterns	~	~	~		~	~				
Statistics Canada	Taxfiler Data	~	~		~	~	~		~		
Citizenship and Immigration Canada	Permanent Residents Data Cube	~	~	~							
Environics Analytics / Canada Post	Postal Code Conversion File 🛠	~								~	
Environics Analytics	ENVISION CensusPlus 🛠	~	~	~			~	~		m	m

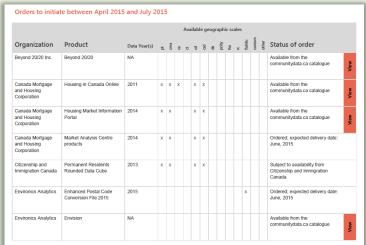
Municipality Neighbourhood

Blockface

Where to find datasets

Schedule B

List of data that we have acquired (or will acquire) in a given program year



communitydata.ca catalogue

Online repository of datasets

DATA GROUP	Displaying	1 - 30 of 692
Beynd 20/20 Professional Browser Building Permits Canadian Business Patterns Canadian Houses Patterns Canadian Houses Ordered Canadian Houses Ordered Canadian Houses Ordered Canadian Houses Ordered Canadian Survey or Blabality Census, 2006 - Hoelie Canadian Survey Canadian Houses Canadian Survey Canadian Houses Canadian Survey or Blabality Census, 2006 - Hoelie Canadian Survey Canadian Houses Canadian Survey Canadian Houses Canadian Survey Canadian Houses Ca	THE	F-01: Summary table, 2013 Taxfiler (T1FF) - Family Data
DATA PROVIDER	dt	F-02: Family characteristics, by family type and age group, 2013 Taxfiler (T1FF) - Family Data
Beyond 2000 Caledon Institute of Social Policy Caneda Mongage and Housing Corporation Canedan Whom Libraries Council Employment and Social Development Caneda Employment and Social Development Caneda Employment and Social Development Caneda Environce Analysis	TH .	F-03: Census families by age of older partner/parent and by number of children, 2013
GEOGRAPHY	TIFF	Taxfiler (T1FF) - Family Data
Any> YEARS WITHIN DATA Any> 6	,/id.	F-04: Distribution of total income by census family type and age, 2013 Taxfiler (T1FF) - Family Data
Search		F-05: Census families by total income and by number of children, 2013

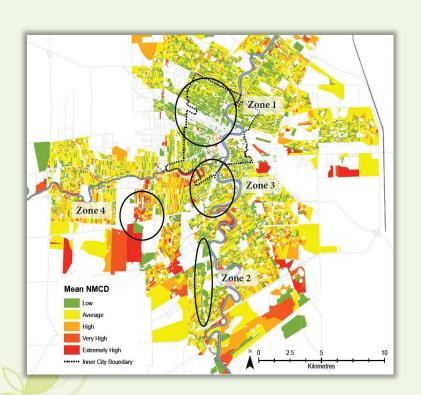


WHAT HAVE OTHER MEMBERS DONE WITH THE DATA?



Living in the Red: Exploring Winnipeg's Debt-Scape

Winnipeg, Manitoba

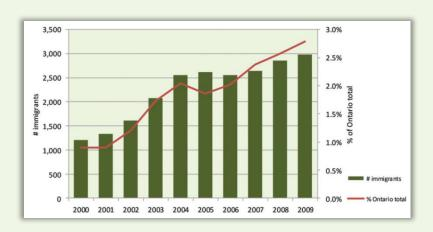


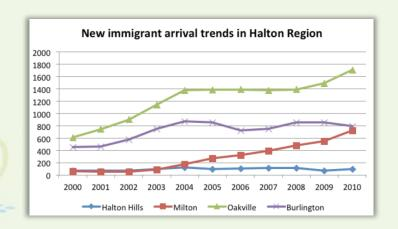




Halton Newcomer Strategy: 2013 Community Indicators Report

Halton Region, Ontario









The Global City: Newcomer Health in Toronto

Toronto, Ontario

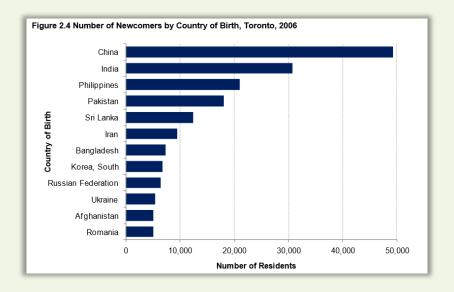



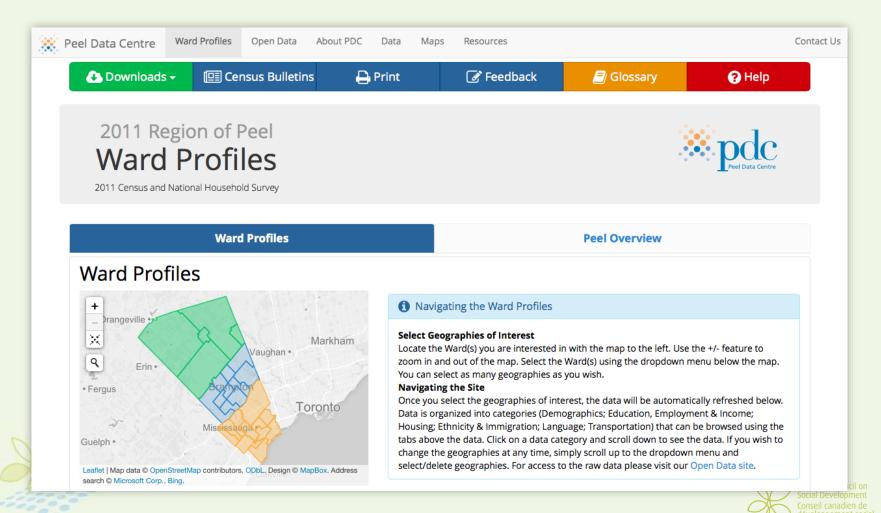
Table 2.3: Population by Period of Immigration, Sex and Age, City of Toronto, 2006								
Sex/Age Group	Total City Population	Newcomers (arrived between 2001 and 2006)	Longer-Term Immigrants (pre-2001)	Canadian- Born				
Both sexes	2,476,565	267,855	969,865	1,184,235				
Males	48.2%	47.5%	46.6%	49.5%				
Females	51.8%	52.5%	53.4%	50.5%				
<15	16.5%	18.1%	2.2%	28.2%				
15-24	12.8%	16.0%	8.5%	15.1%				
25-44	32.2%	48.7%	30.2%	29.2%				
45-64	24.9%	13.7%	36.5%	18.4%				
65 or older	13.5%	3.5%	22.6%	9.0%				





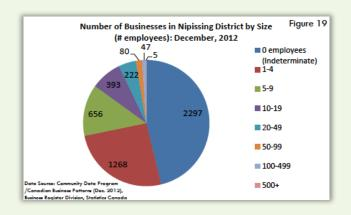
2011 Region of Peel Ward Profiles

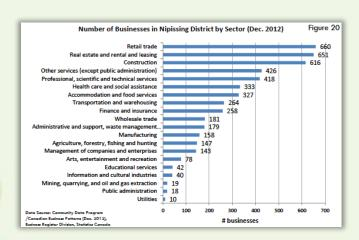
Peel Region, Ontario




Ontario Works Service Plan, 2013-2014

District of Nipissing, Ontario

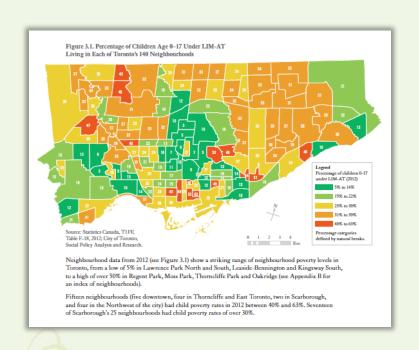









The Hidden Epidemic: A Report on Child and Family Poverty in Toronto Toronto, Ontario







Low Income Trends in York Region – 2000 to 2011

York Region, Ontario

